

STAFF REPORT

ROLLING HILLS ESTATES

April 26, 2016

MEMORANDUM

TO: MAYOR AND CITY COUNCIL

FROM: GREG GRAMMER, ASSISTANT CITY MANAGER

SUBJECT: TRAFFIC AND SAFETY COMMITTEE ACTION ITEM FROM

MEETING OF APRIL 6, 2016: PALOS VERDES DRIVE NORTH AT EASTVALE ROAD - REQUEST FOR EQUESTRIAN

CROSSING

The following action item was recommended to the City Council at the Traffic and Safety Committee meeting on April 6, 2016:

TO RECOMMEND TO THE CITY COUNCIL:

- 1. IMPROVEMENTS TO THE TRAIL FROM EASTVALE ROAD TO CRENSHAW BOULEVARD INCLUDING THE REMOVAL OF BUSHES, INSTALLATION OF "TURNING VEHICLES YIELD TO PEDESTRIANS" SIGN AND SIGNAL OPERATIONS ANALYSIS AND ADJUSTMENT TO ADDRESS PEDESTRIAN/EQUESTRIAN CONCERNS AT THE CROSSWALK ON PALOS VERDES DRIVE NORTH AND CRENSHAW BOULEVARD;
- IMPROVEMENTS TO THE TRAIL ON THE SOUTH SIDE OF PALOS VERDES DRIVE NORTH, INCLUDING TRAIL AND BRUSH CLEARANCE, MINOR GRADING, SIGN RELOCATION AND REMOVAL OF TWO PEPPER TREES, FROM EASTVALE ROAD TO 3739-3815 PALOS VERDES DRIVE NORTH; AND
- 3. INSTALLATION OF AN EQUESTRIAN CROSSWALK ON PALOS VERDES DRIVE NORTH AT 3739-3815 PALOS VERDES DRIVE NORTH TO INCLUDE CROSSWALK MARKINGS, WARNING SIGNS WITH RECTANGULAR RAPID FLASHING BEACONS AND IN-ROADWAY WARNING LIGHTS.

ALL THE STATE OF T

MEMORANDUM

APRIL 6, 2016

MEMORANDUM

TO: TRAFFIC AND SAFETY COMMITTEE

FROM: GREG GRAMMER, ASSISTANT CITY MANAGER

JOANNE ITAGAKI, TRAFFIC ENGINEERING DEPUTY

SUBJECT: PALOS VERDES DRIVE NORTH AT EASTVALE

ROAD/BRANDING IRON LANE - REQUEST FOR EQUESTRIAN

CROSSING

BACKGROUND

At its January 27, 2016 meeting, the Traffic and Safety Committee considered the request from the Westfield Park Recreation and Parkways District #12 and the residents of the Westfield neighborhood for a lighted crosswalk on Palos Verdes Drive North at Eastvale Road/Branding Iron Lane. After receiving public testimony, the Committee directed staff to study other options including:

- 1. Placing a lighted crosswalk at another location on Palos Verdes Drive North farther away from Eastvale Road;
- 2. Improvements to the trail from Eastvale Road to Crenshaw Boulevard including signal operation to address pedestrian/equestrian concerns at the crosswalk on Palos Verdes Drive North and Crenshaw Boulevard; and
- 3. Improvements to the trail along the south side of Palos Verdes Drive North from Eastvale Road to Rolling Hills Road.

TRAIL OBSERVATIONS AND RECOMMENDATIONS

Staff walked the trail along Palos Verdes Drive North from Crenshaw Boulevard east to 3739-3815 Palos Verdes Drive North (aka "No Name Street") **Exhibit A.** Our observations are as follows:

 3739-3815 Palos Verdes Drive North is approximately half-way between Eastvale Road and Rolling Hills Road.

- This is a more appropriate location for a trail crossing because there are fewer traffic lanes to cross than at Eastvale Road and it is farther away from Crenshaw Boulevard; also, equestrians are currently crossing in this area.
- This crossing would include crosswalk markings, warning signs with rectangular rapid flashing beacons and in-roadway warning lights similar to the crossing on Palos Verdes Drive North west of Crenshaw Boulevard. (<u>Exhibit B</u>)
- There is a public turnout on the south side of Palos Verdes Drive North at 3739-3815 Palos Verdes Drive North.
- The current path along Palos Verdes Drive North is narrow but with some minor grading and trail clearance, a wider path could be accommodated.
- Some slope areas would need to be cut back (minimally) but would not require retaining walls.
- A wider path would require some removal/trimming of shrubs and removal of two Pepper trees that are experiencing severe decay (hollowed out) and marked for removal. The two removed trees would be replaced with two new Pepper trees. (<u>Exhibit C</u>)
- The "Rawhide Lane" street sign would need to be relocated. (<u>Exhibit C</u>)
- This path would not include a three-rail fence because Palos Verdes Drive North is immediately adjacent to the path.
 - Accidents or emergencies involving eastbound vehicles would not have a place to pull over if a three-rail fence was installed.
 - Eastbound bicycles would also be prohibited from pulling off the travel way
 if a three-rail fence was installed.
- The existing trail between Crenshaw Boulevard and Eastvale Road is partially owned/operated by the Westfield Park neighborhood association and the City. Westfield Park owns the section from Eastvale Road to a point near Palos Verdes Drive North. The City owns the section from the point near Palos Verdes Drive North to Crenshaw Boulevard.
 - The City side of the trail requires some brush clearance, including tree and bush trimming.
 - The trail can be widened by realigning the three-rail fencing along Palos Verdes Drive North.
 - There will continue to be a break in the three-rail fencing at the existing bus stop.

- Additional three-rail fencing can be added from beyond the bus stop to the catch basin (~50 feet).
- The City will remove the three bushes between the bus stop on Palos Verdes Drive North and Crenshaw Boulevard. This will clear the trail and provide a larger staging area for equestrians at the corner of Palos Verdes Drive North and Crenshaw Boulevard. (*Exhibit D*)
- Install R10-15 "Turning Vehicles Yield to Pedestrians" signs for northbound right turn traffic on Crenshaw Boulevard. (*Exhibit D*)
 - Additional signal operation analysis will be conducted to determine if changes to the operation can be made to better accommodate pedestrians/equestrians and minimize traffic operation.

Staff does not recommend extending the trail on the south side of Palos Verdes Drive North to Rolling Hills Road due to several limitations identified through visual inspection including: steeper slopes, some drop off areas, more trees for possible removal in the area, and power pole and guy wires locations.

RECOMMENDATION

It is recommended that the Traffic and Safety Committee recommend:

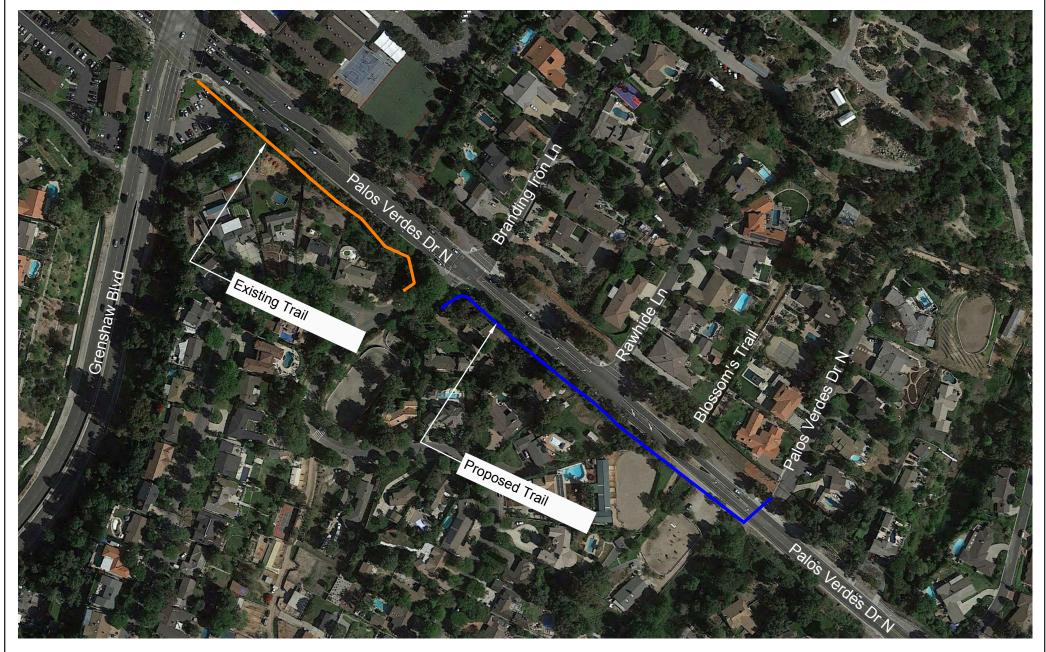
- 1. Improvements to the trail from Eastvale Road to Crenshaw Boulevard including the removal of bushes, installation of R10-15 "Turning Vehicles Yield to Pedestrians" sign and signal operation analysis and adjustment to address pedestrian/equestrian concerns at the crosswalk on Palos Verdes Drive North and Crenshaw Boulevard
- 2. Provide direction to staff regarding trail improvements to the south side of Palos Verdes Drive North and the request for a lighted crosswalk.

Attachments

Exhibits A - D

Traffic and Safety Committee staff report dated January 27, 2016

E:\RHE\DRAFT PVDN-Eastvale Equestrian Xing Request.docx





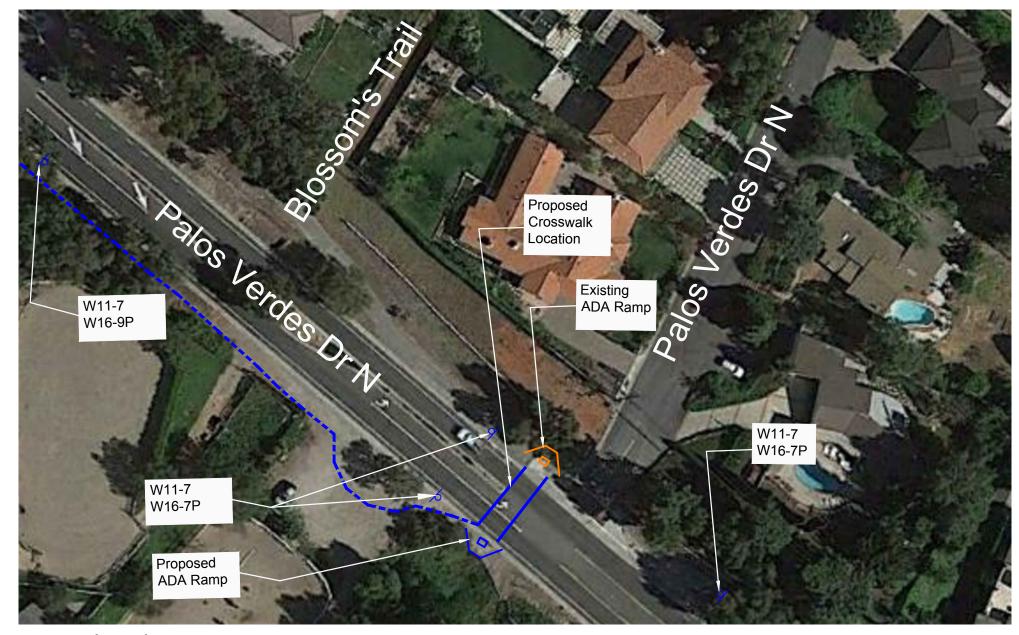
Legend

= Proposed Trail
= Existing Trail

Existing and Proposed Equestrian Trail (PVDN/Crenshaw Blvd)

Exhibit A





Legend



=== = Proposed Trail

= ADA Ramp

₩16-7P

= Proposed Crosswalk

= Proposed Sign

W11-7

W16-9P

Proposed Equestrian Trail Crosswalk (PVDN/PVDN)

Exhibit B

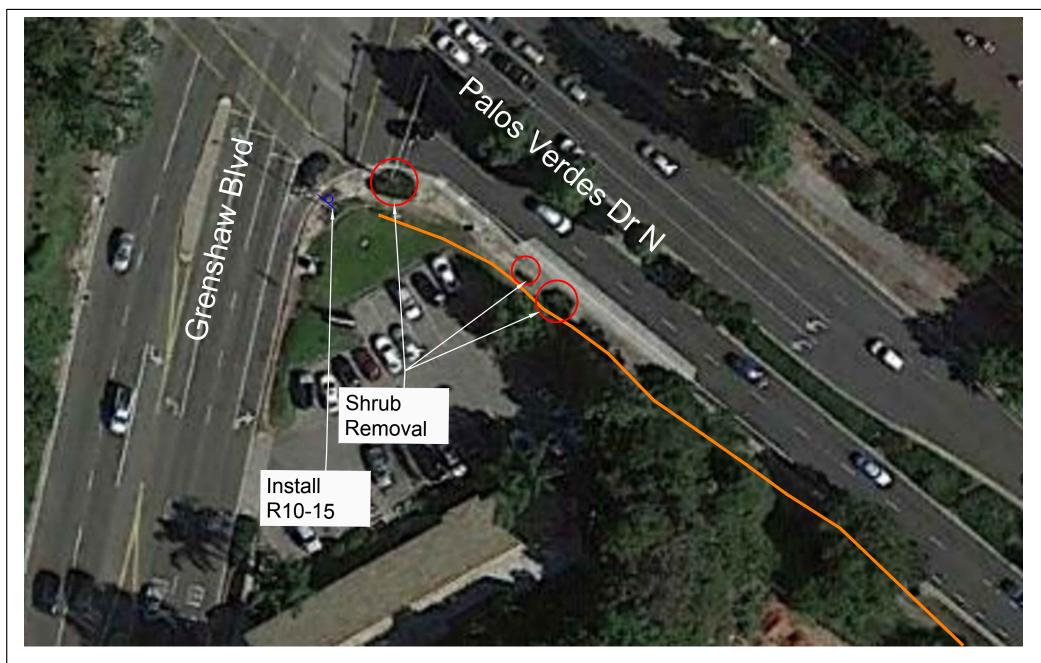






Anticipated Tree Romoval and Sign Relocation (PVDN/Eastvale Rd) Exhibit C







Legend

= Existing Trail
= Shrub Location

= Proposed Sign



R10-15

Anticipated Shrub Removal (PVDN/Crenshaw Blvd)

Exhibit D



THE STATE OF THE S

MEMORANDUM

JANUARY 27, 2016

MEMORANDUM

TO: TRAFFIC AND SAFETY COMMITTEE

FROM: GREG GRAMMER, ASSISTANT CITY MANAGER

JOANNE ITAGAKI, TRAFFIC ENGINEERING DEPUTY

SUBJECT: PALOS VERDES DRIVE NORTH AT EASTVALE

ROAD/BRANDING IRON LANE - REQUEST FOR EQUESTRIAN

CROSSING

BACKGROUND

The City received the attached letter from the Westfield Park Recreation and Parkways District #12 and the attached petition signed by residents of the Westfield neighborhood, as well as non-residents, requesting the installation of a lighted crosswalk on Palos Verdes Drive North at Eastvale Road/Branding Iron Lane.

DISCUSSION

Observations were made of the intersection of Palos Verdes Drive North at Eastvale Road/Branding Iron Lane. There were no pedestrians or equestrians observed crossing Palos Verdes Drive North at this intersection. However, this does not account for other times of the day, not specifically observed, when pedestrians and/or equestrians cross at this intersection. During peak hours, the estimated traffic volume on Eastvale Road was approximately 500 vehicles and on Branding Iron Lane was approximately 150 vehicles.

There are several equestrian trails in the vicinity of Palos Verdes Drive North and Eastvale Road/Branding Iron Lane (*Exhibit A*).

- The Palos Verdes Drive North Trail (PVDN Trail) is on the north side of Palos Verdes Drive North. The PVDN Trail extends through the limits of Rolling Hills Estates.
- The School Trail intersects the PVDN Trail approximately 200 feet west of Branding Iron Lane
- On the south side of Palos Verdes Drive North is the Ranchview Trail. The Ranchview Trail runs from the Hammerschma Trail approximately 800 feet east of Eastvale Road to approximately 250 feet east of Ranchview Road where it continues south.

 The Palomino Trail runs along the east side of Eastvale Road and intersects the Ranchview Trail just before Palos Verdes Drive North.

The intersection of Palos Verdes Drive North and Crenshaw Boulevard provides equestrian push buttons on all corners to activate the pedestrian crossing signals. The <u>Palos Verdes Peninsula Horsemens Association Trial Guide</u> shows the crossing for equestrians on the west leg of the intersection.

The traffic circulation at the subject intersection is heavily impacted by the traffic signal at Palos Verdes Drive North at Crenshaw Boulevard. Vehicles on Eastvale Road and Branding Iron Lane enter onto Palos Verdes Drive North in gaps in traffic often a result of the signal at Palos Verdes Drive North/Crenshaw Boulevard.

FINDINGS AND ALTERNATIVES

Use of Existing Equestrian Trails

Exhibit A identifies that the Ranchview Trail provides access to the Palos Verdes Drive North Trail at the signalized crossing at Palos Verdes Drive North/Crenshaw Boulevard. The equestrian and pedestrian push buttons at the intersection provide clear direction to equestrians and pedestrians on when to cross the street.

Field observations of the Ranchview Trail between Eastvale Road and Crenshaw Boulevard indicate there is some over growth of trees/shrubs. This over growth appears to also be occurring on the Ranchview Trail as it extends back to the Hammerschma Trail. This over growth could be discouraging the use of the Ranchview Trail by equestrians (and pedestrians).

A more detailed review of the Ranchview Trail between the Hammerschma Trail and Crenshaw Boulevard would determine the exact steps necessary to improve this part of the trail for equestrian users.

Based on the location of the existing equestrian trails and signalized access, equestrian crossings at Palos Verdes Drive North/Crenshaw Boulevard are most appropriate.

Crosswalk

The California Vehicle Code (CVC) Section 275 indicates that crosswalks exist at an intersection whether they are marked or unmarked:

275. "Crosswalk" is either:

- (a) That portion of a roadway included within the prolongation or connection of the boundary lines of sidewalks at intersections where the intersecting roadways meet at approximately right angles, except the prolongation of such lines from an alley across a street.
- (b) Any portion of a roadway distinctly indicated for pedestrian crossing by lines or other markings on the surface.

Notwithstanding the foregoing provisions of this section, there shall not be a crosswalk where local authorities have placed signs indicating no crossing.

The intersection of Palos Verdes Drive North/Eastvale Road-Branding Iron Lane has unmarked crosswalks at the intersection. There are no existing signs prohibiting the

crossing.

The California Manual on Uniform Traffic Control Devices (CA MUTCD) provides guidance on when marked crosswalks should be considered. The Section 3B.18 of the CA MUTCD states:

⁰⁸ Crosswalk lines should not be used indiscriminately. An engineering study should be performed before a marked crosswalk is installed at a location away from a traffic control signal or an approach controlled by a STOP or YIELD sign. The engineering study should consider the number of lanes, the presence of a median, the distance from adjacent signalized intersections, the pedestrian volumes and delays, the average daily traffic (ADT), the posted or statutory speed limit or 85th-percentile speed, the geometry of the location, the possible consolidation of multiple crossing points, the availability of street lighting, and other appropriate factors.

09 New marked crosswalks across uncontrolled roadways should include alone, without other measures designed to reduce traffic speeds, shorten crossing distances, enhance driver awareness of the crossing, and/or provide active warning of pedestrian presence, should not be installed across uncontrolled roadways where the speed limit exceeds 40 mph and either:

- A. The roadway has four or more lanes of travel without a raised median or pedestrian refuge island and an ADT of 12,000 vehicles per day or greater; or
- B. The roadway has four or more lanes of travel with a raised median or pedestrian refuge island and ADT of 15,000 vehicles per day or greater.

The CA MUTCD guidelines indicate several items should be considered before marking a crosswalk including the following:

- Number of lanes There are four travel lanes on the west leg of Palos Verdes
 Drive North and three travel lanes on the east leg.
- Presence of a median There is a raised median on the east leg and a two-way left turn lane in the west leg of Palos Verdes Drive North.
- Distance from adjacent signalized intersections Palos Verdes Drive North/Crenshaw Boulevard is approximately 740 feet west of the subject intersection.
- Pedestrian volumes and delay No pedestrians were observed crossing at the subject intersection. It is estimated that less than 30 pedestrians/equestrians cross at the subject intersection per day. The delay is unknown.
- Average daily traffic The average daily traffic (ADT) on Palos Verdes Drive North is approximately 27,000 vehicles per day (vpd). The estimated ADT on Eastvale Road is approximately 5,000 vpd. The estimated ADT on Branding Iron Lane is approximately 1,500 vpd.
- Posted/statutory/85th-percentile speed The posted speed limit on Palos Verdes Drive North in the vicinity of Eastvale Road/Branding Iron Lane is 40 mph. This changes to 35 mph west of Crenshaw Boulevard. Eastvale Road is posted 25 mph. The prima facie speed limit on Branding Iron Lane is 25 mph.
- Geometry of the location The intersection of Palos Verdes Drive North/Eastvale Road-Branding Iron Lane is a four-legged intersection. The westbound direction provides a left turn lane and a through/right lane. The eastbound direction provides a through lane and right turn only. There is a two-way left turn lane on the west leg of Palos Verdes Drive North providing left turn access into Branding Iron Lane and a "refuge" area for left turns coming from Eastvale Road.
- Possible consolidation of multiple crossing points This is not applicable at this location.
- Availability of street lighting There is a street light hanging directly above the

subject intersection.

• Other appropriate factors – Not applicable.

The installation of a marked crosswalk on Palos Verdes Drive North at Eastvale Road/Branding Iron Lane is not ideal but could be implemented. Such a crosswalk could increase the number of pedestrians/equestrians crossing at this location. However, crossing would require users to determine appropriate gaps in traffic in which to cross.

Based on the location of the existing equestrian trails, existing ADA ramps and the "Westfield" neighborhood sign, a marked crosswalk could be installed on the west leg of the intersection. Access would require adjustments to the existing equestrian trails and ADA ramps would need to be provided at the crossing. Equestrian crossing signs would also be installed. **Exhibit B** provides a conceptual plan of a crosswalk at the intersection. The construction cost to install the crosswalk with appropriate signs and markings, ADA ramps and extended trails is approximately \$30,000.00.

Rectangular Rapid Flashing Beacons

Rectangular Rapid Flashing Beacons (RRFBs) are warning beacons generally used as supplemental emphasis to warning signs. They are typically installed at high-pedestrian volume locations with either high vehicle conflict or special conditions where pedestrian have difficulty finding appropriate gaps in traffic to cross. The City has installed these beacons at 2 locations along Palos Verdes Drive North (near Academy Drive/City Hall and at Moccasin Lane/Silver Saddle Lane).

The installation of RRFBs would be appropriate in conjunction with a marked crosswalk at Palos Verdes Drive North/Eastvale Road-Branding Iron Lane. The beacons would supplement the equestrian crossing signs at the intersection. The RRFBs would be activated by users (equestrians, pedestrians, etc.) to provide additional warning to motorists approaching the crosswalk. The construction cost to install the RRFBs and equestrian/pedestrian push buttons is approximately \$25,000.00.

In-Roadway Warning Lights

In-roadway warning lights (IRWLs) are special traffic lights installed in the roadway surface to warn motorist they are approaching a condition on or adjacent to the roadway that might require the motorist to slow down and/or stop. They are normally used with marked school crosswalks, marked midblock crosswalks and other situations involving pedestrian crossings. The City has installed IRWLs at two locations along Palos Verdes Drive North (near Academy Drive/City Hall and at Moccasin Lane/Silver Saddle Lane).

The CA MUTCD does provide guidelines on when IRWLs are to be considered. Section 4N.02 states:

- 14 The following shall be considered when evaluating the need for In-Roadway Warning Lights:
- A. Whether the crossing is controlled or uncontrolled.
- B. An engineering traffic study to determine if In-Roadway Warning Lights are compatible with the safety and operation of nearby intersections, which may or may not be, controlled by traffic signals or STOP/YIELD signs.
- C. Standard traffic signs for crossings and crosswalk pavement markings are provided.
- D. At least 40 pedestrians regularly use the crossing during each of any two hours (not necessarily

- consecutive) during a 24-hour period.
- E. The vehicular volume through the crossing exceeds 200 vehicles per hour in urban areas or 140 vehicles per hour in rural areas during peak-hour pedestrian usage.
- F. The critical approach speed (85th percentile) is 45 mph or less.
- G. In-Roadway Warning Lights are visible to drivers at the minimum stopping sight distance for the posted speed limit.
- H. Public education on In-Roadway Warning Lights is conducted for new installations.

The CA MUTCD guidelines indicate several items should be considered when evaluating the use of IRWLs.

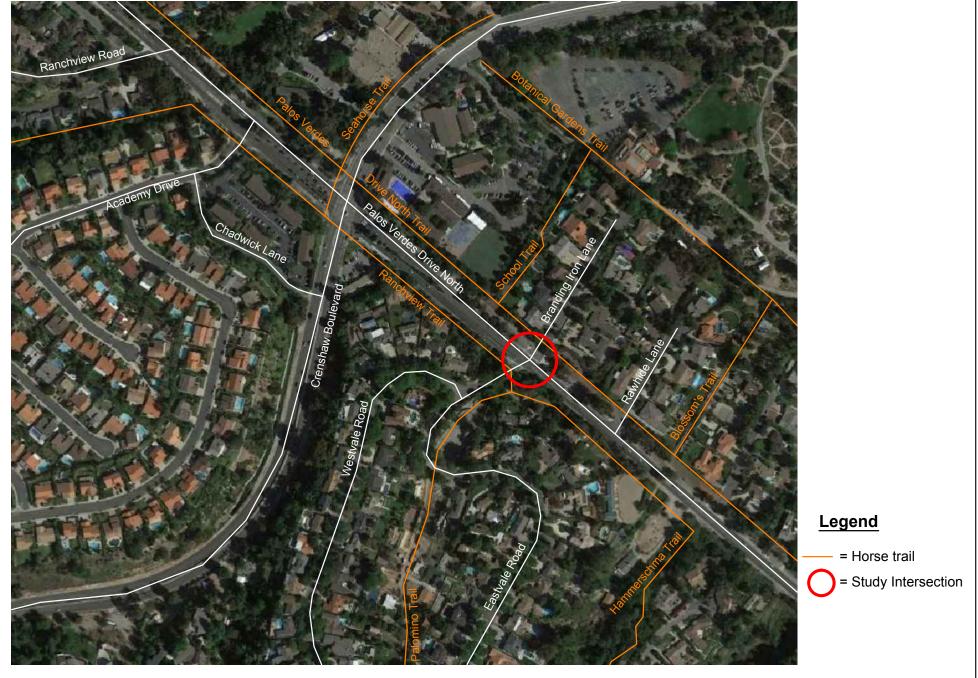
- Crossing controlled or uncontrolled This crossing would be uncontrolled.
- Compatible with safety and operation of nearby intersections This location would be compatible and comparable to the existing IRWLs near Academy Drive/City Hall.
- Standard signs/markings If the marked crosswalk were installed, the standard signs and markings would be in place.
- Forty (40) pedestrians during two hours during a 24-hour period Estimated number of pedestrians/equestrians currently crossing at this location is less than 30 in a 24-hour period. Installation of a marked crosswalk could increase this usage.
- Vehicular volume exceeds 200 vehicles per hour (vph) for urban/140 vph for rural during peak-hour pedestrian usage – Based on the ADT on Palos Verdes Drive North, this intersection would exceed these measures.
- 85th percentile speed is 45 mph or less *The posted speed limit on this section of Palos Verdes Drive North is 40 mph.*
- IRWLs visible to drivers The IRWLs would be visible to drivers.
- Public education The City has already implemented IRWLs which has made the public aware of this traffic control device.

The installation of IRWLs on Palos Verdes Drive North at Eastvale Road/Branding Iron Lane could be implemented with both the marked crosswalk and RRFBs. Even with the IRWLs and RRFBs, the equestrians/pedestrian users are still required to cross at appropriate gaps in traffic. The construction cost to install the IRWLs and equestrian/pedestrian push buttons is approximately \$45,000.00.

RECOMMENDATION

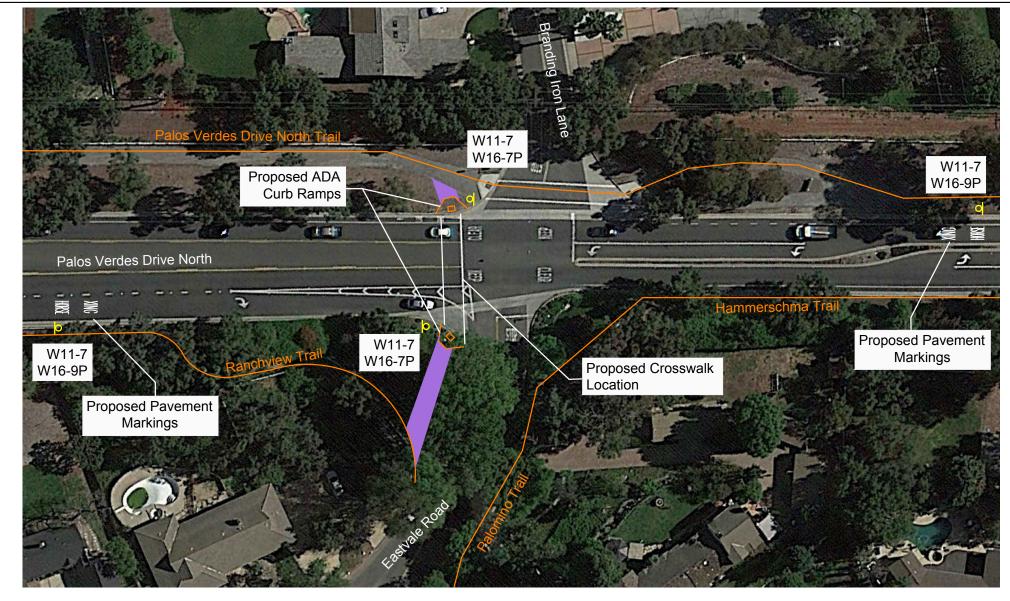
It is recommended that the Traffic and Safety Committee discuss the request for an equestrian crossing at the subject intersection, receive public testimony and provide direction to staff regarding the request.





Equestrian Trails Map Exhibit A



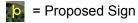


Legend



— = Horse trail

= Proposed horse trail





W11-7

AHEAD

W16-9P



Crosswalk Conceptual Plan Exhibit B



CO/GG for Traffict Dapety Agashe

Westfield Park Recreation and Parkways District #12 26610 Eastvale Road, Palos Verdes Peninsula, CA 90274

December 4, 2015

Doug Pritchard
City Manager
Rolling Hills Estates
4045 Palos Verdes Drive North
Rolling Hills Estates, CA 90274

Subject: Request for Lighted Crosswalk at Intersection of Eastvale Road and

Palos Verdes Drive North

Dear Mr. Pritchard,

The intersection at Palos Verdes Drive North and Eastvale Road is a dangerous intersection. There has been numerous accidents and a more recent accident involving a horse and a car at the intersection of Eastvale Road and Palos Verdes Drive North. This intersection is a crossing point for vehicles, horse riders, bicycles, hikers and pedestrians particularly children walking to and from school.

Vehicles driving east on Palos Verdes Drive North drive fast in the right hand lane to beat the traffic and swerve over to the left hand lane in this intersection with no regards to anyone crossing in this area. Please note that the right hand lane becomes the turning lane into the Westfield Neighborhood.

The crosswalk at Crenshaw does not provide a practical option for horseback riders crossing PV Drive North. The trail leading to this intersection from Westfield is narrow, and visually obstructed. The entrance to the trail in Westfield is hazardous requiring riders to execute a street crossing behind a blind curve; i.e. vehicles entering Westfield from the west have no visibility of the trail entrance. As the trail approaches the intersection with Crenshaw, it narrows and runs through a bus stop, feet from a stationary bench. The waiting area at the crosswalk is also

restrictive and hazardous. Finally, the entrance to the network of equestrian trails north of PV Drive North is closer to the entrance to Westfield than it is to the intersection with Crenshaw; crossing at Crenshaw constitutes a significant and impractical detour.

While crossing PV Drive North in front of the entrance to Westfield, pedestrians, horse riders, and cyclists, often become trapped in the middle of PV Drive North between eastbound and westbound traffic. Eastbound vehicles *may* stop, abiding by the Keep Clear markings on the roadway. Pedestrians, cyclists and horse riders will then begin to cross. But westbound drivers are less visually aware of the traffic conditions at the entrance to Westfield. They may even speed up in an effort to "make the light" at the intersection with Crenshaw, trapping pedestrians, cyclists and horseback riders between two streams of traffic.

Practically, drivers do not consistently heed the Keep Clear markings on the roadway. Even when traffic traveling in both directions is at a standstill at the entrance to Westfield, the intersection is usually blocked by vehicles impeding access, visibility and safe crossing conditions.

The Westfield Park Recreation and Parkways District and the Westfield Community respectfully request that the City of Rolling Hills Estates put a crosswalk, flashing lights, and updated intersection painting at the intersection of Eastvale Road and Palos Verdes Drive North, and that this item be placed on the agenda for your next City Council meeting.

Westfield Park, Recreation and Parkways District #12

Alan Hoffman

Secretary

To Whom It May Concern:

I am writing to you today in regard to an event that happen two weeks ago. A horse was hit in October crossing the road at the entrance to Westfield and had to finally be put down. I have lived in Westfield for over 40 years and have seen three horses and one rider be killed crossing Palos Verdes Drive North.

I should have done something 40 years ago but never followed through. I have seen children hit crossing at the Westfield Entrance as they were walking their bicycles across the intersection to get to the bike trails to go to Dapplegray School. There is no safe trail for horses or pedestrians on the south side of Palos Verdes Drive North to Rolling Hills Road. I walked to school with my grandchild last week and felt it was unsafe to cross over from the south side to the north side at Crenshaw. Three stop lights and the cars never did not stop for us. This is extremely dangerous! The next day I decided to check out the lighted crossing light from the City Hall to Academy Hill which is for horses and pedestrians. I stayed there for 7 hours, minus running home for some lunch. I only observed two pedestrians and not one horse. Westfield has a large number of equestrians as well as many more small children that walk to the four schools in the vicinity.

Westfield is the gateway to the trail system on the south side of Palos Verdes Drive North, and I believe that we need a lighted cross walk for both Pedestrians and Horses to cross safely. This would help these drivers to really take notice when most are going way too fast for this road as it is.

At this time there is no safe crossing for our children or our horses anywhere between Crenshaw Blvd. and Rolling Hills Road. It is our hope that the City of Rolling Hills Estates will investigate this situation and hopefully come to the conclusion that a lighted crosswalk is needed at the intersection mentioned above. We would like this put on the agenda for the January City Council Meeting.

I have included over three hundred names that are hoping that you will take the time to really consider this issue. I realize that we have included 30 names of young people in Westfield who also ride and walk to school, but I want them to feel like they have a voice and can make a difference. I hope you agree.

Thank you for your time and effort in considering this issue.

Respectfully,

Dee Keese (310) 377-977 3

swimdude 64@earthlink. net

Residents of Westfield

Petition requesting a lighted crosswalk from the entrance of Westfield neighborhood, Eastvale Rd. crossing Palos Verdes Drive North.

(Print Name)

(Signature)

(Address)

1. DEE KEESE Der Keer 26750 Eastvale Road 2. Doug Kufus Tolach 27252 EASTVALE P.D. 3. Debber Brik Dubbir & Bun 20811 EAStrale 4. Wendy Williams Meyery Williams 26834 Eastvale 5. Anne-Marie Ket. Jun-M. 14. 26707 Eastvale. 6. Micale Grayes Mirab Graves 27043 Eastvale Rd. 7. Mirta Abel Mynd Noul 26902 EASTVOLE Rel Wallay 2000 FASTVOR Rel. 9. Ju Machuzik JOE MACHUSZEK 26803 EASTVALE 27065 848fugle KD 10. ESTUBLE ALEK

(Print Name)	(Signature)	(Address)
n Danitza Bare	27 Jacob Bay	26810 Eastvale Pol Palos Veraes Pen CA
12. Chip Houske		27401 Eastvole Rd.
13: Julie Houske	Jule sparke	2744 EASTVALERD DVP, CA 90274
14. Oorge Lann	rell Doyle Gay	1 27337 Summyridge (a 9027 L
15. Or Cert	JAY	PALOS VERDESPENINSULA
6. FarenDaces Cutte	KARA)	26728 WESNALE RD. PALOS VERDES PENINSULA
17. Jell	JEFFREY	CA 90274 27240 SUMMRIOLE RD PUP, CA 90274
18. BahBaybani Trelisa	n Ladaskeek	27336 Eachvale Rd, AP
19. Nancy Kellog	Manay C. Kellong	27522 Rainbau Riogo A
20. Kuladhu Kel	logy Kichars M. KELL	ETSTE PAINEN RIDGE B
	1 Ta	

Residents

(Print Name)	(Signature)	(Address)	
21. Russell Link	Pu Zi	27065 EASTVALE RY	
22. MARK AByne	end	26722, Easterle	,
23. Shoshana Cuttur	- Shotharn lui	the 26641 Westrale Rd	۵
24. Soz, CALCOTT	Jun Colin	# 26946 EASTVALE X	4
MACHELLE ADEL	M.edkel-	2692 EASTVALERD	7 -
26. ANNE VANDERL	ip ComeRland	Orly 27255 SUNNYR	/DGX
27. Erin Di Maggio	Erin Di Magga	0 2685/ Eastvale Rd	
28. John Klanin	Jahny Ycler	tin 26707 Eastvale Rd	
29. Wicholas Klan	in Ajchdag Man	M26707 East Va	(e Ro
30. John Klarin		26707 Eastvalers	

(Print Name)

(Signature)

(Address)

31. JOE SACKSON JENSTY 27331. EASTWALE DO PUP 90274
32. Lara Shirikjian 27046 Sunnyridge Rd 9027
33. Vatché Shirikjian holley 27046 Sunnyndge Rd 9027
34. Dana Traversi Pause Flace, 27274 Kasta
35 JULY GUS OHESSON Jail & Remon 27437 EASTURE RD
36. Naveed Hussain Affre PVP, CA 90274
37. BIERRE KREISA SAFE 27435 SUNNY RIOSE RIV
38. CHRIS CAROPINO Che Cym 26825 Westvole DR
39. Brenda Caropiro Bulle Corpo 26825 Westrate Rd
40. Alan Hoffman alballe 26672 Eastrale Rd.

(Print Name)	(Signature)	(Address)	
4. Susan Fetters	Avan Itle	DOTE CH GOZTY	e R
42. Brian Fetters	Buin Lettero	27078 Sunnyridge	Rd
		Heros East Ret	
		He708 East fuld	
45. Julie Brown	Jalu Brown	27503 Eastvale R	L
46. Mark Brown 1	Nour B	((
47. KRISHAY SAK	of hesage	27 333 lai Bou Rid	R
48. Pascale Pothos 16 MARLON QUESAVO	Palall At 2	1401 Rays gow Redge	
	mm	24864 EASTVALE	LD,
50. Barbara Oswald	Barbaru & Qu	26819 EASTUAL world PVP 90274	

(Print Name)	(Signature)	(Address)
51. Linda. Forschen	Aftorschen:	26761 EstaloRd Palos Vardosten, 90274
s 2. Bichard Porschau		PUP POZY
53. Ilanka Maxia	Me	PUP, 90274
S4. Rick Heaver	P.A.	26750 EASTVALE 21 - PN.P. 90274
55. ANDREA CHURCH		27435 SUNNYRIDGE RA PUP CA 90274
56. Archana Sharma	Madre	
57. DAVID BRIDE	SNELL Pflidge	ll PVP. CA. 90274
	CNELL Benbora B.	udgred PVP. CA. 90274.
9. DAN BALL	26661 FASTV	alefof PVP 90274
10. Ein Rygn		(310) 413-4679
<i>O</i>	P.V.P. PA	
	90244.	

	(Print Name)	(Signature)	(Address)	
	at Jame Tetton	Zuria fet	Herry Blen Ln.	
T. 1	62. July John	Aug June	20 Pay Belan Ch	
)W(63. June 100		2010 Bolan Ja	
	4. ather fetter		Hegy Bolan	
	65. Botsy & Where	n Schoellin Bette	Sepath 27023 Epstrale	
			27226 Sunnyridge	
	to emekfolik.	KENNETH VALKAJ	27226 SunyRidgeRol	
	68. Affet How	Robert Keese	27346 Eastred Rd.	
	69. Danica M. Keese	Danica M. Keese	27346 Eustrale Pel,	
	10. Mayra Gonzalez	MJ	26864 Eastvale Rd.	

(Print Name)

(Signature)

(Address)

71. Barbara Donner Barbare Donne 27215 Eastvale &l 73. Mary Sabatasso Mary Sabatas 26974 Eastvale Pd 14. Frank Sabatasso Frank Sabatas 26974 Eastvale Re 75. Sam Di Maggio Sams Dilley 26851 Eastrale Pel. Matte 27147 TRAVIS 40. 17. Degry Kliss 2666 : Eastvale RJ. Rundley 27010 Sunyridge & 10. Casey Olsen Cyller 27010 Sunnyridge go. DOUG ELDEN Sougelle 26750 EASTVACE RD.

(Signature)

(Address)

81. Sharon Goodberry Sharon Goodlery 27015 Sunnyridge
82. Meraldine Trivati Geraldine Trivedi 26915 Eastale
83. Nikhil Trivedi John 26915 Eastale
84. Robert Cattin CofeR att 2 Brandy Iron In
85. Tevesa Catten Juga Caller 2 Branding Iron Cone
86. Dandra Dandra Leure 27317 Sunnyri
85. Tevesa Cathin Juen Collin 2 Branding Landene Sandra Lund 86. Dandra Dandra Lend 27317 Duanyri 87. WAYNE LUND HOLP W/ Jul 27317 Sunnyri
8. Day 7/ Dong Keese 26750 Eastvale Rf.
& Taller ED FULLER 26938
90. Pea Fullen South 26938 Eastvale

(Print Name)	(Signature)	(Address)
91. Louis Vidal	Empl	2 6750 Eastvale
92. BobFlioR	Bob Slin	26760 Eastuale
93. MI O FF	LIOR	26760 Eastvale
94. Scott Wildma	n the	20 Pony Ln.
95. Hanay Wildon	New Goden	20 Pany In.
96. Phil Cutled	THINK	26641 Westryle Rosed
97. <u>Alyssa</u> Ross		27035 costude rd
98. Chery Ross	Clary	27035 Rastuale rd
99. Alefya Hussain	Myllunain	27/25 Sunnysdgeld
100. Patricia Ahthe	ay letnin hot h	27504 Sunagridge Ed

(Signature)

(Address)

10 1. Thomas Anthony	Thomas atten	27504 Snungvidge De.
102. JAMES LYLE	John Lyr	26912 Eastvale Rd. Palaner Truel
103 Sersan Kathe	5/y Eatherly	Palaner Trul
10 4. Ruth Sobech	Rever Soba	1 Dry PO Box 4080 Pales Vend
05. ROBEMA BANGO	in Solf Ju	26341 EASTVALE 2005 P.J. ?. CA 90274
0 6. RON ISRAEL	Rulden	27115 TRAVIS LW. PUP Cq. 90274
07. Tom Cyr	Mully -	27036 Sunnyridge Rd. Rolling Hills, CA 90274
10 8. Susan Cig	My	27036 Sennyralge Rd Rolling Hills, CA 90274
09. James D Vand	ever Mcdre	27448 Eastvaleko P.V.P. CA90274
1 10. JOHN WEATHE	BUNDANDO DEL	26841 BASTVALLE NS.

(Signature)

(Address)

(11. CHRYSANTHIE CHAMIS Chiffis des	26727 Westvale
112. MICHAEL TRILLER MASS.	26727 Westvale
113. LAWRIE MARGRAVE Skaurie Margia	in 27501 RANBOW BIDGERL
14/1/anda Raneshin 6/6	
115. Pot Kaneshin Fort	
16. hi asomo Menose 6	
117. Richard Jan	316 413-6531
(8. BRAO BAREZ PR	
119 6SEPH & EIKEN TABARCS	310377-2794
120	

(Signature)

(Address)

121. SUZanne Johnspar Symbol 218162 Eastray Rd
122 JEFF JOHNSON Jeff 2402 Eastwork Rd.
123. Julie Salomon Juli Sulan PVP
123. Julie Salomon Alis Sulma PVP 124. Marshal Salomon PVP
125. Mary Jane Avasheben MAlle 27526 Sunnyidge Roa
126. Fichand Stonis Quely then 26736 Fastvale Rd.
127. / mf aking En Each, 26716 Fristvale
128. Ohny Fasking Leany Eacher 26716 Eastvale
29. Joseph G. M. Ernings S Joseph. 19th 26807 EASIAG REP.
130. Doub Austin 20 26718 Westvace RD AUA.

(Print Name)

(Signature)

(Address)

131. Michelle Duarte Michelle 2007 Nestvale Rd. 132. Juanta Boulger Juante Boulger 27526 Eastvale Pd 13 3. Rick Boxcon / MM/ 13 4. Jess Boulger July 27526 Fastrele Rd. 136. John Woodcock Mhoodel 26647 Westrak Rd 137. Swan Tabak Susan Tabak 26647 Westvalle Rd 138. Hnne Goethe Come Soute 27147 Travis In. 139. RUDY DE LEON KV. QoSen 26930 EASTVALE DR. 140. MARIA DE LEON Maria De Leon 26930 EASTVALE DR.

Residents of westfield

Petition requesting a lighted crosswalk from the entrance of Westfield neighborhood, Eastvale Rd. crossing Palos Verdes Drive North.

(Print Name)

(Signature)

(Address)

141 Diana M. Jones	Jiana Mones	26963 Éastvale Rd	l «
142. Wyman Jones 1	D. Wymar Jones	26963 Eastvale Rd.	.
143. Tiffang Chia C			
144. Chil	An Olive	26120 Eustorlek	Ú.
145. Mary Jo Curwen			
146. Prias Ford Fe	*#		
147. Thuley Sylves	ter the	Spuile 268191	Leid v
148. Jennifer Ise	Ω . I Ω		
149. Zella Roth	gole ROA	4335 EXVLTANT DR R	PV
150. Shelly Roth	Shilly	4335 Exultant Dr. P.	PV

Residents

(Print Name)	(Signature)	(Address)
Rebekah 151. Hoyle	Petloyle	20751 Eastvale Road P.V.P. CA. 90274
152. SHAWE OPHONELL	Sandala	26751 EASTVALERO P.V.P. CA 90274
153. Kettoyle	Hottoyle	HERST ENSTURY
154. Aaron De Santis	and Sasant	26751 Eastvald RD
155. I Frency Bayano	Willinger	Bobbwet Valored Rost PNP OGODON
156. George Brunn	Ay Bry (26653 Westvale Rd.
37. Dava Cox	Balan Car	27280 Eastwelch.
158. Marion Sini	Ks Mus Zur	1 26856 Eastval
		26722/2016RO
110. J. ha Artell	John Shilliss	27320 Enstuale

Residents

(Print Name)	(Signature)	(Address)
181. Mari Ang Alu	in Meila	26824 Easterna
182 <u>Jane</u> Co		27644 Sunny ridge
163. Jos Cano		27644 Sonnytida
16 4. Nicholas Hoplscher	1 2 2 .	27444 Sunnyridge Rd
165. Kylee Hoelscher		27494 Sunnyvidge Rd
166. Chase Houste Cindy Byrr 167. Cund Byrr	ne	27401 Fastvale Rd. 26722 Eastvale
§ 8		
<i>6</i> 9		
<i>1</i> 2 0		

NOV. 2015

Petition requesting a lighted crosswalk from the entrance of Westfield neighborhood, Eastvale Rd. crossing Palos Verdes Drive North

Non-Residents - of westfield (Print Name) (Signature) (Address) Cuce SAN PEDRO Calle Aventura RPV 90275 8. KATHY KEEVE Kathyk 9. Amber Friend Johle

Non residents

Petition requesting a lighted crosswalk from the entrance of Westfield neighborhood, Eastvale Rd. crossing Palos Verdes Drive North.

(Print Name)	(Signature)	(Address)	
11. Marilou Batayo	on USB	POBOX 4703 &	_
12. Audrey Scott	Audreschatt	2275 W. 25 M St. San Pedro, CA 907	
esident) My/bra Oliver		27311 Rainbox PUP 90274 X	e) 1/6
14. Raron Jarbe		PPV	
15. Cathy Schmid	Carralle	Manhatan Beach	
6. Maria	muñoz.	RPU	
17. Jodie	MarholZ	RPV	
18. Amy Motham	22 Motham	DVE	
19. Doug Motham	Dong Mottran	PVE	
20. Heide Gert	14de/plane	r Redundo Beac	lay.

(Print Name)	(Signature)	(Address)
21. Donna Bazan	Confina	27915 Ridgebrook Ct., RPV, CA
22. Edward Bazan	M. Soff	27915 Ridge brooket. RDV. CA. 90275
22. Edward Bazan Jennifer O'Neil 23. Ferr	Inny O'Vall	28230 Trailviolers Dr. RPV. CA 90275
24. Lycha Rich		21 Packet Rd. RPV 90275
25. BARBARA FLIOR	<u>Stlii</u>	RPV, CA 10275
26. Raul Outego	Raul Ortega	Huntington Park
27. DUTANG Jul	ine of	Hunturgton Back
28. Edward Jul	(/ ^	n II
29. Marie Sutte	er More	2902 Crownview Dr RPV, CA 90275
30. Sigan Col		1325 Angler Pl

(Print Name)	(Signature)	(Address)
31. DAYFON Arellano	- Dia	Redordo Beach
32. <u>()</u>	7 Etin Gwernsey	Recionalo Beach
33. Kim Triolo	Little	RHE
34. R. S. Con	Denise Stone	RPV
35. Savannah Edmo	ds Janous	RHE
36. KELLY HOLT	Kelly on Hola	Seal Beach
37. Lesshe Dany	er Jacifla	on Manhotlan Red
38. NE YECV	- Offe	RPV
39. Elisabeth Ry	n Elisabet gre	4 Packet, RR.
40, Ted Shirle	STHIS	If Packet RPV

MON- RESIDENTS

Petition requesting a lighted crosswalk from the entrance of Westfield neighborhood, Eastvale Rd. crossing Palos Verdes Drive North.

(Print Name)	(Signature)	(Address)	weifuld
41. NEbbie BECK	Durid	Bur 268	SIL EASTER
42. MICOLO Grayes	ASUAL DOLANY	27043 Eas	Frale Rd.
43. JOSE LOFEZ			
44. Judith Nix C	Festist 16	27255 Sunny	idge Rel
45. DONNA HIGEWI	OCF Domble	enby 1229 1 MM	St. MBCH
46. SANDRA NOBUNAGA	Sandia No bunage	2221 W. 177 TH ST	TORRANCE, CA 908
47. Wendy Nobunaga	Mentyhlun	P1 224 W. 17	7thst-Tornun CA948
48. ELVIS DELVAILE	De Dliele	Lowita Feed.	INC.
49. Jack HOY	S/ch_	F.CV.	
10. Harry Daw Jewell.	Man Amore	W RHE	

(Print Name)	(Signature)	(Address)
51. MARIA O'CONNOR	Manore	210738 Sharewood Rd. RPV 90275
52. Julie Chen	95	6305 Ridgepath Ct. Rp V9027.
53. Trudy Dellant		2336 Chalson Ry PVE, (A 9 027C
&4. Diane Krieger	Sep	2676 P.V. Dr. N RHE
\$5. Charles Bursss	CA3	27939 Ridgeldo H ()
ge.Carolina Kroon		
97. CAROL SEFCH	EL anolyde	L38 MELALANE, RAV 90275
Margaret 88. Robinson	1///2	5401 Callede Ricardo Torr- 90505
Jan Spak	Jan Spik	Santa Horica 90403
80 Cynthia Hang		26445 Dun 2000 Rd. RHE CA90275

	Non-Residents		
(Print Name)	(Signature)	(Address)	0.11
61. Mackenste Tillas	Norly	3 MIGGER	dge L.N
62. Jake Denying	10 P	3 Norgan	lane RH
6. RYON TIMES 1	ASN/ROSE	3 Mallerite	el-M. RH
64. Isela Briser	448	- 2564 El Dora	do St Tomo
65. Michael Wasylydyn	Mulaselpl	\$ 707 4th S	t. Hermosa
6. Rathleen Kramer	- A Brane	2 207 4th S	t Hermoso
57. Tom DalPont: <	ROS	2336 Uhelser Ross	d RVE
s. Marina Marina Marie 18.8	1/	2336 Chelsen Rua	(RVE
9. Tocker DelPart Ju 10. Jany DIX	Else De Port.	2336 Welson Ros	NE
10. < /any > > 1	Park	PILE	alteressings and a second and a

Non- Residents of Westfield

(Print Name)	(Signature)	(Address)
71. Lenore Vasey X	enore lasey 1421	Via Arco PUECA 9027
72. Edwing Juple	E. 6 30	Cullingwoon 2HE
33. Diana Barber D		
74. Cera Hease Elliot	ather 2	9177 Oceanvidge Or RPV
75. David Greene	Just Lopen	Tonard
76. Frederick Thornbu		
77. Robert Thornbe	erah H	PVE
78. Carol Hicks Card	Malu Co	yarilo
79. M. Kanis - Sen	Gav	deng
PO. G.P. Kolshare-Junker +	ffulfuch 14900	S Western As

	Non-Residents	
(Print Name)	(Signature)	(Address)
81. Jahrson	Luste	Tal. MIDINIERIOSE CARE
82. Dellajade	ED.	Middleridgellerth
83. JOHN ON	RRL	7 N MINDLEKINSE LA
84. Kaiser Fox	Therm Sug	6 Williams Ly Cone
85.	Micon	3 Middle ridge 10, with
86. Melanie Tilles	NA AR	3 middleridge In North
87. Isahella Hokama	Jan 14 m	209 Via Colosa
88. MARILYN MACHEOT	Marly Mudied	3 Muddleredge do Se
89. Hol Fur	nmit 279	31 Summyredge

(Print Name)	(Signature)	(Address)
91. John Ollen	Jahrffler	PVF
92. Sada O//en	aller	PVE
93. 5 calles 5 ch	Andrew Johnson	Ruly Fin
94. Cat Spyd.	el Colqu	Ill so Rankon RHE
95. Shelly Anderson	Sheljang	Redund Beach CA 1704 Houses Are 70278
96. Peter Michel	Allen	26943 Lheles Low Rd RDV, CA 90275
97. Michele Higgin	s Atha	R.P.V.
98. Joanie Gale		2405 Via Sobrasti PVE
99. Christopher Gal	10ep	2400 Via Sobrant,
00. 797 Baldum	A Lee	and the second s

NOV. 2015

Petition requesting a lighted crosswalk from the entrance of Westfield neighborhood, Eastvale Rd. crossing Palos Verdes Drive North

Under- 18 years of age

		- 7 - 4 - 0 6	
	(Print Name)	(Signature)	(Address)
	1. Sharra Weatherbu	mShaira & Mp	26841 EASIDIE RD 7.4.P CARDA75
	2. Sjerra Ryan	Siever Rya	10 27115 Travis Care
	3. Khai Weather	bunn	26841 EASTING ROPS CAPORTY
	4. Makenna Mo-	Hum makenna mattras	3700 Via Palomino PVE
	5. Alyson Mothra	n Alysm methras	13700 Via Palomino PVE
	6. TO3 NUQ edra shy byg	TOSHUG Dro sep.	64 27526 Enroying Rd.
	7. Nikolas Bazan		27915 Riggebrook Ct. RPV, CA
	8. Thania	keese	27346 Eastvale El
	9. Alexa Rose Max Ryan o. Max Ryan	Ryan-Shirts	4 Packet Rd: RPV
₩ Partings	o. Max Ryun	maxRym	4 Packet Rd, RPY

Under- 18 years of age

	uci do yeuro or i	48
(Print Name)	(Signature)	(Address)
pr. Lydia O'Nei//	Lydia O Neil	RPU.CA 90275 RPV.CA 90275 Poll 2 RPV. CA 90275
12. Emily O'Nell	Emilyo	Poil 2 PPV: CA 90275
13. Alexa Sutter	ara statter	2902 Crauniew Dr. RPV, CA 90275
		4 Packet Ra, ROV
_	•	Ci+ 29177 Oceanidge Or FEV
16. NKKI Krishman	· Wikki	19900 S. Western Ay
	,	14900 S. Western Au
18. Daviel	al	2564 eldonodo 84
19. Eur O'Comer		26738 shorewood Rd. RRV
zolhase Housict	Charl Trous	Re 27401 ROSTValero

Under- 18 years of age			
(Print Name)	(Signature)	(Address)	
21. Channon Chen	Aldr.	6305 Ridgepathet.	
22. Kelsie Burruss	Welsie Be	\$927939 Ridgebux	
23. Lindsey Burns	or and the second	27939 Ridgebluf	
24. Tustin BRUNN	Leisten Brum	26053 NESTVALE RD	
25. THENUT BANNOC	AR 2	explosition le	
26. Emily Aye	Enily	26445 Dunwood Rd.	
27. Katey bearge	Kally Loons	27616 Eastvale Rd	
28. Eden Houske	Eden Houske	27401 Eastvale Rol	
29. Grace Higgins	Gracey Higgins,	RPV	
30. Kebey Higgins		RPV	
21. R. W. 11		RPU	

Under- 18 years of age

(Print Name)	(Signature)	(Address)
1. Corendyle	Court for	31 silvers addle Lane
2. Ashley shen	Montysh	5 Averida De Rosa
3. Amanda Lee	Janoba Lee	5957 Flambeau Pd
4. Sachi Keller	Deri Adm	
5. Courtney Callega	Caustiny, Callega	El Segundo
6. Zakkeryvilla	EaRPery willo	210/1 Lasque
7. Sara Conton	Sara Conlow	Ranonos Palos Verde
8. JUlie Sylvest	Julie Sylves	t 3721 PV Dr. N.
9. Michelle Sylvest	Mercelle Mora	3721 PV Dr. No.

(Print Name)	(Signature)	(Address)
1. Phil Sutter	Mysto	2902 CROWNVIEW DRIVE Rancho Polos Verles, (A 90775
2. JACKIE HALLNON	Hanner	3910 W 73451 TORRANCE, CH90505
2. JACKIE HAUNOR MELISSA ROXER 3. Melissa Dos		GOIY R.P.V.
4. Patty Maral		543 Whiting St- El Segundo, CA 9024
5. Monika Larsen	No f	2122 Albury Ave. Long Beach CA 90815
6. CANDACE LIHAH	Cardace L. Hom	26802 Rolling Hills Rolling Hills Estates Cd 90274
7.		
0		
8		
9		

December 5, 2015

Traffic and Safety Committee City of Rolling Hills Estates 4045 Palos Verdes Drive North Rolling Hills Estates, Ca 90274

RE: Lighted Cross Walk at Westfield Entrance



Greetings!

I am a 36 year resident of Westfield.

I am writing to lend my support for a LIGHTED CROSS WALK at the intersection of Eastvale Road and Palos Verdes Drive North.

This crosswalk will provide safe crossing for both children, adults, and the many horseback riders that cross PV Drive north into Westfield to enjoy the wonderful trail system.

Thank you for your interest in this matter.

Sincerely yours,

Mary Sabatasso 26974 Eastvale Road

Palos Verdes Peninsula, CA 90274

msabatasso@aol.com

Greg Grammer

From:

Doug Prichard

Sent:

Monday, December 07, 2015 12:19 PM

To:

Greg Grammer

Subject:

FW: Westfield crosswalk

Doug Prichard City Manager Rolling Hills Estates

----Original Message-----

From: Erin Ryan [mailto:ebryan377@aol.com] Sent: Saturday, December 05, 2015 4:25 PM

To: Doug Prichard

Subject: Re: Westfield crosswalk

As a resident for 18 years, I can honesty say a crosswalk at Westfield's entrance is imperative. We had a horse hit while the rider was trying to cross PVDN (the horse was eventually euthanized). I have the nerve racking experience of trying to cross myself with my own horses. I do not let my daughter ride across at all by herself. Adults and children alike have trouble crossing on foot. It is time city representatives start to take an interest in the people who use that area. I strongly believe protection of lives, both human and pet, qualifies that intersection for a crosswalk. Please act accordingly and make those decisions that we all know will increase the safety of those who use the Westfield entrance.

Erin Ryan Westfield Resident (310)413-4679

Sent from my iPad

Greg Grammer

From: Doug Prichard

Sent: Monday, December 07, 2015 2:59 PM

To: Greg Grammer

Subject: FW: can you please relay this correspondence to RHE Traffic Commission?

Attachments: image-20.pdf

Doug Prichard City Manager Rolling Hills Estates

----Original Message-----

From: Clint Patterson [mailto:clint_patterson@yahoo.com]

Sent: Monday, December 07, 2015 12:56 PM

To: Doug Prichard

Cc: Dee Keese; Ray Cruz; Roger E. Hawkins

Subject: can you please relay this correspondence to RHE Traffic Commission?

Dear Doug,

Could you please relay this letter to your city's Traffic Commission?

Our group (Caballeros) is in support of the efforts by RHE residents to lobby for a highly visible crosswalk near Westfield area and PV Drive N.

Thank you for your consideration and assistance.

Clint Patterson

310.541.3062